
4 Limelands Site photographs















































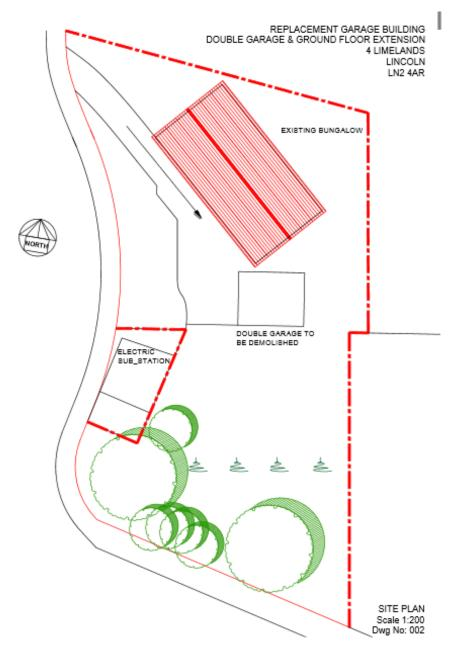




## Site Plan

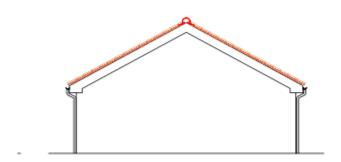


## Existing plans

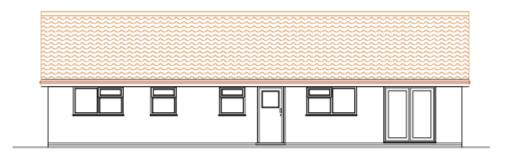




EXISTING SOUTH WEST ELEVATION



EXISTING SOUTH EAST ELEVATION

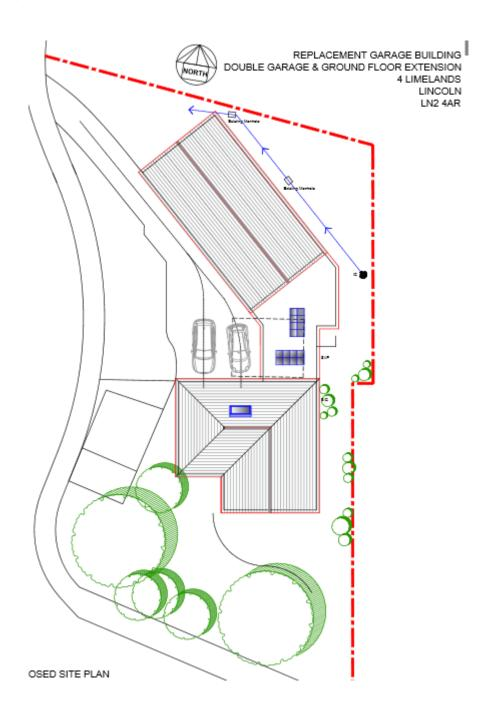


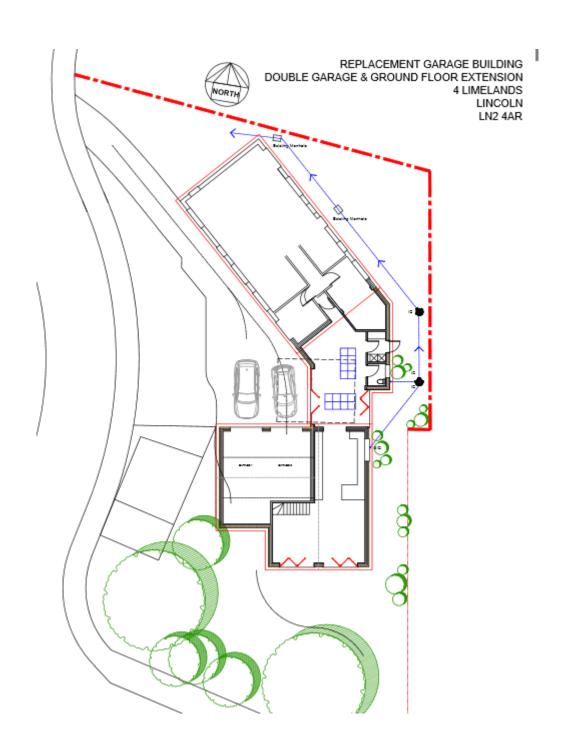
EXISTING NORTH EAST ELEVATION

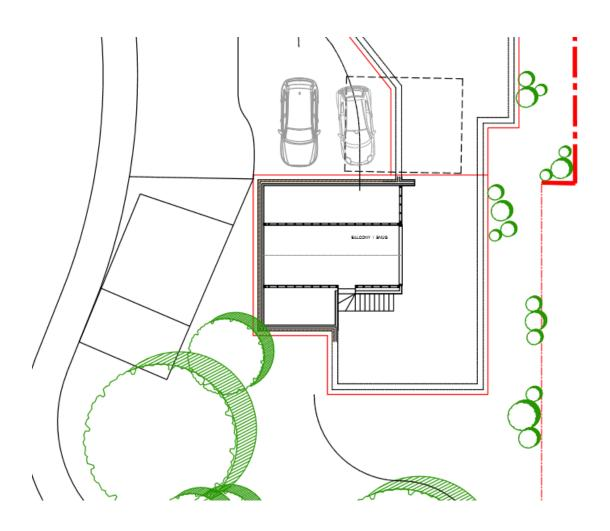


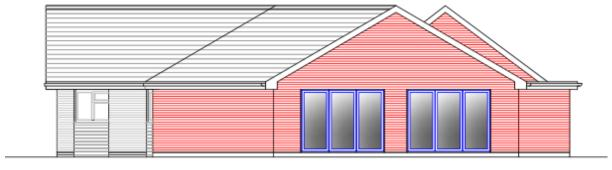
EXISTING NORTH WEST ELEVATION

## Proposed plans

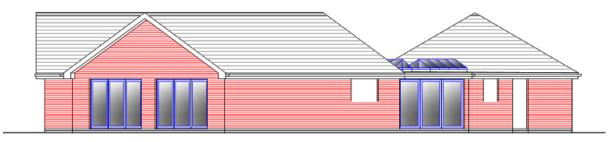




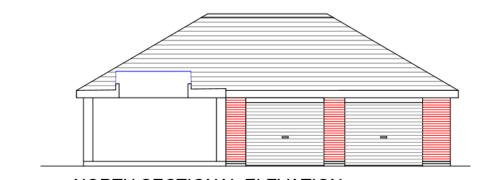




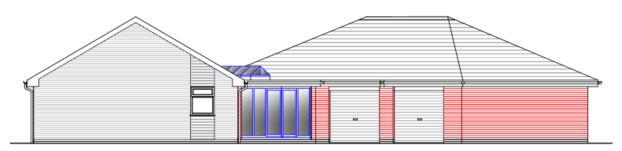
SOUTH ELEVATION



SOUTH EAST ELEVATION



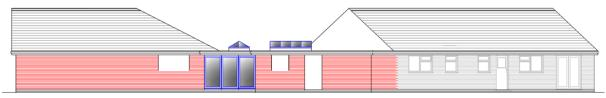
NORTH SECTIONAL ELEVATION



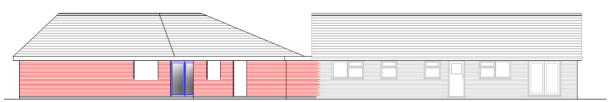
NORTH WEST ELEVATION



SOUTH WEST ELEVATION



EAST ELEVATION



NORTH EAST ELEVATION



WEST ELEVATION

## Levels survey and sections

